

# **SFD Lite Report**

# Sreemangal Municipality Bangladesh

This SFD Lite Report was prepared by CWIS-FSM Support Cell, DPHE

Date of production: 18/07/2023 Last update: 09/04/2025



# 1 The SFD Graphic

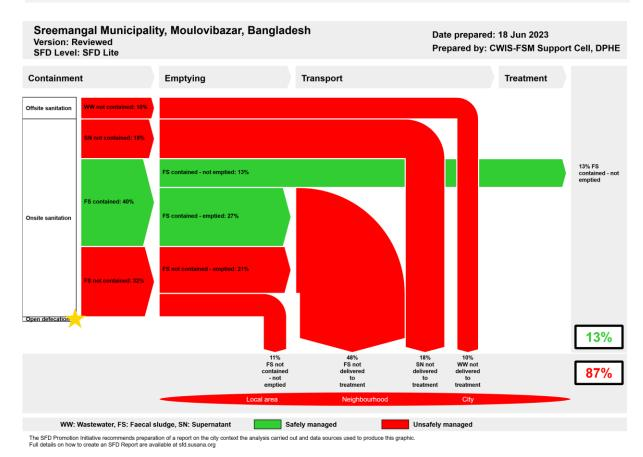


Figure 1: SFD Graphic for Sreemangal Municipality.

#### 2 SFD Lite information

#### Produced by:

- Dr. Abdullah Al-Muyeed, Chief Operating Officer, CWIS-FSM Support Cell, Department of Public Health Engineering (DPHE); Md. Shafiqul Hassan, Co-Chair, CWIS-FSM Support Cell, DPHE; Md. Tawhidur Rahaman, Technical Expert, CWIS-FSM Support Cell, DPHE; Parimal Kumar Dev, CEO, Municipal Association of Bangladesh; Md. Tahmidul Islam, Technical Lead, WaterAid Bangladesh and Md Zarif Oeishik, Associate Officer, WaterAid Bangladesh.

#### **Collaborating partners:**

 WaterAid Bangladesh, Municipal Association of Bangladesh (MAB), Onushandhani Creeds Ltd, and Sreemangal Municipality played vital roles in collecting and sharing data and producing this SFD graphic and SFD lite report.

Date of production: 09/04/2025



## 3 General city information

**Geography:** Sreemangal Municipality lies within Sreemangal Sub-District (Upazila) within the Moulvibazar District (Zilla), under Sylhet Division. The geographical coordinates of Sreemangal are 24°18′29.88″ N and 91 43′59.88″ E (Figure 3). The district is bordered on the north by the Maulvibazar Sadar Upazila, on the south by the Indian state of Tripura, on the east by the Kamalganj Upazila, and on the west by the Upazilas of Chunarughat, Bahubal, and Nabiganj. <sup>1</sup>

**Categorisation:** The Local Government (Municipality) Act of 2009 classifies Municipalities of Bangladesh into A, B, and C classes based on their annual income. It is a category A Municipality. The Municipality was formed in 1st October, 1935 and consists of 9 wards (Figure 2).

**Demography:** According to the population census in 2011 by the Bangladesh Bureau of Statistics (BBS), the population of Sreemangal Municipality was 23031. The urban population growth in Sreemangal is 1.88% per year. Considering 10% floating population, such as farmers and traders coming to the city every day, the present (2023) population is estimated to be around 31,679 (Table 1). The projected population growth rate for Sreemangal Municipality is 1.88%, up to 2030. The household survey results show that majority of the occupation is business (42%), followed by private service (26%) and self-employment (6%).<sup>3</sup>

**Climate:** In Moulvibazar, the wet season is hot, oppressive, and mostly cloudy and the dry season is warm and mostly clear.<sup>4</sup> The maximum mean temperature observed is around 27°C-30°C between March-August, with the minimum mean temperature of 11°C – 15°C in December-January. The annual average rainfall is about 2,081 mm, according to BMD (2003-2019).

**Hydrology:** Bilash (Gopla), Gopbia, Phulchhari, Udnachhari, Barmachhari Rivers lie around the study area. Hail Haor is another notable water body.<sup>5</sup>

**Housing:** The household survey included the different types of residential structures in the Municipality which are pucca, semi-pucca, tin-shed and kacha/jhupri houses.

- Pucca: (houses single or multi-storied built with substantial materials such as brick, cement, and concrete),
- Semi pucca: houses (either the roof or the walls, but not both, are not made of pucca materials),
- Tin-shed: (roof of the house made of corrugated iron sheets)
- Kacha/Jhupri: roof and walls made of temporary materials like bamboo, paper boards, polyethylene sheets, and the floor made of mud etc. <sup>6</sup>

**Water status:** The main sources of water for drinking and for household activities include supply water, plain tube well and tube well with pump.<sup>7</sup>

<sup>&</sup>lt;sup>1</sup> https://en.banglapedia.org/index.php/Sreemangal\_Upazila

<sup>&</sup>lt;sup>2</sup> KII at Sreemangal Municipality

<sup>&</sup>lt;sup>3</sup>KII and field visit during Baseline survey 2023

<sup>&</sup>lt;sup>4</sup> https://weatherspark.com/y/111978/Average-Weather-in-Maulavi-B%C4%81z%C4%81r-Bangladesh-Year-Round

<sup>&</sup>lt;sup>5</sup> https://en.banglapedia.org/index.php/Sreemangal\_Upazila

<sup>&</sup>lt;sup>6</sup>KII and field visit during Baseline survey 2023

<sup>&</sup>lt;sup>7</sup>KII and field visit during Baseline survey 2023



Table 1: City profile (Source: Sreemangal Municipality Office).

Population parameters	Value		
Estimated population, 2023	31,679		
Households, 2023	7,024		
Area, sq.km	2.30		
Total roads, kms	46		
Total drains, km	73		

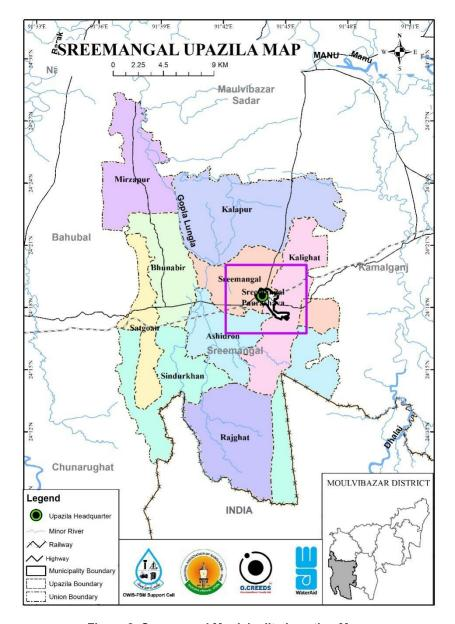


Figure 2: Sreemangal Municipality Location Map.



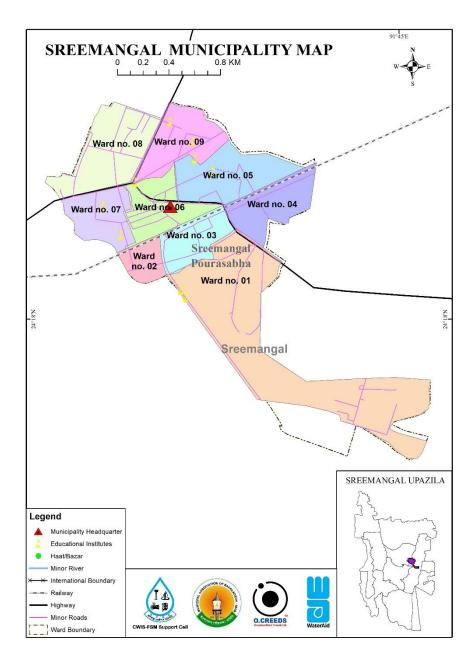


Figure 3: Sreemangal Municipality Ward Boundary Map.



#### 4 Service outcomes

The city does not have a dedicated sewerage system and most sanitation systems available in the town are classified as onsite systems (90.1%). The main types of toilet facilities are septic tanks connected to a soak pit, to an open drain, to a water body or to open ground, and lined tanks or lined pits, with no outlet or overflow.

Table 2 summarizes the sanitation systems in use, as well as estimates of the population connected to each system. For the onsite sanitation systems, it shows the proportions of each from which faecal sludge is then emptied, transported to treatment and treated. For the offsite systems (toilet discharging to open drain), it shows the proportion of wastewater delivered to treatment and treated.

Cantainmant								
Containment								
System type	Population	WW transport	t WW treatment	t FS emptying	FS transport	FS treatment	SN transport	SN treatmen
	Рор	W4c	W5c	F3	F4	F5	S4e	S5e
System label and description	Proportion of population using this type of system (p)	Proportion of wastewater in open sewer or storm drain system, which is delivered to treatment plants	Proportion of wastewater delivered to treatment plants, which is treated	Proportion of this type of system from which faecal sludge is emptied	Proportion of faecal sludge emptied, which is delivered to treatment plants	Proportion of faecal sludge delivered to treatment plants, which is treated	Proportion of supernatant in open drain or storm sewer system, which is delivered to treatment plants	Proportion supernatant open drain storm sew system that delivered t treatment plants, whicl treated
T1A1C6								
Toilet discharges directly to open drain or storm sewer	8.1	0.0	0.0					
T1A1C7								
Toilet discharges directly to water body	1.5							
T1A1C8								
Toilet discharges directly to open ground	0.3							
T1A2C5								
Septic tank connected to soak pit	6.6			70.0	0.0	0.0		
T1A2C6								
eptic tank connected to open drain or storm sewer	45.2			71.0	0.0	0.0	0.0	0.0
T1A2C7								
Septic tank connected to open water body	4.4			71.0	0.0	0.0		
T1A2C8								
Septic tank connected to open ground	0.5			71.0	0.0	0.0		
T1A4C10								
ned tank with impermeable walls and open bottom, no outlet or overflow	0.2			100.0	0.0	0.0		

Table 2: SFD Matrix for Sreemangal Municipality.

The figures shown in Table 2 and elaborated in the following section are derived from information obtained through household surveys (HH), interviews with key informants (KII), and discussions in focus groups (FGD) (as shown in Figure 4).

Overview on technologies and methods used for different sanitation systems through the sanitation service chain is as follows:



#### 4.1 Offsite Systems

The city does not have a dedicated sewerage system. However, during field observation and HH survey, it was found that there is a certain area where toilets are directly connected to open drains or storm sewer. Similarly, a portion of septic tanks is directly connected to open drains or storm sewer. Therefore, T1A1C6 system is considered as 8.1% of the total population of the city. Similarly, the T1A2C6 is considered as 45.2% to generate the SFD graphic. In the absence of a sewerage system, the faecal sludge and the supernatant in T1A2C6 are directly discharged into open water body or the environment untreated.

#### 4.2 On-site Sanitation Systems









Figure 4: Household survey and consultations at Sreemangal Municipality. (Source: Field Survey, 2023/O.CREEDS WaterAid Bangladesh).

<u>Containment:</u> Almost all the households (90.1%) in the city have their latrine which is connected to single pits, twin pits, septic tanks, or discharged directly into the environment (e.g., open-drain or storm sewer). From the household survey, it was found that 56.7% of the city population uses septic tanks as the containment system, 33.2% of the toilets have single pit systems and 0.2% households use double pits as the containment system. About 9.9% do not have any type of containment and discharges directly to the environment (KII, FGDs, HH survey, 2023).

According to the type of connectivity and features of containment technologies, the discharging points of the toilets are categorized as: 6.6% of the population uses septic tanks connected to soak pits (T1A2C5), 45.2% of the population uses septic tanks connected to open drain (T1A2C6), 4.4% of the population uses septic tanks connected to water bodies (T1A2C7), 0.5% of the population uses septic tanks connected to open ground (T1A2C8), 0.2% of the population uses lined tanks with impermeable walls and open bottom, no outlet or overflow (T1A4C10), and 33.2% of the population relies on lined pits with semi-permeable walls and open bottom with no outlet or overflow (T1A5C10) (KII, FGDs, HH survey, 2023). Thus, at the containment stage, the city's excreta of only 40% of the population are contained. Figure 6 shows pictures of these technologies in operation.



<u>Groundwater Pollution:</u> The depth to groundwater in the city ranges from 4-17 metres. The most common drinking water production technology is the municipal supply water, or a tube-well with a hand pump or motor. Among them, 17% of the households use their own tube-well fitted with electric motor and 17% use their own hand pump tube-well. 61% of the population get supply water from the municipality. The remaining households use community tap/tube-well or neighbour's tap/tube-well. Tube wells of different sizes and depths are generally used to pump water from the subsurface confined aquifers.

During the household visit and FGDs, it was found that around 34% of sanitation facilities are located within 10 metres from the groundwater source. Besides, due to the geographical situation, sanitation facilities are not located uphill of the groundwater sources. According to a survey report on 'Hydrogeological screening, slug test and geophysical logging on observation well units', conducted by the Department of Public Health Engineering (DPHE) on March 2017, drinking water is collected from the confined aquifer (25m-200m) through pumps. Hence, considering all these factors, it is considered that there is not any significant risk of groundwater contamination in the city. Therefore, a low risk of groundwater contamination is considered in the city.

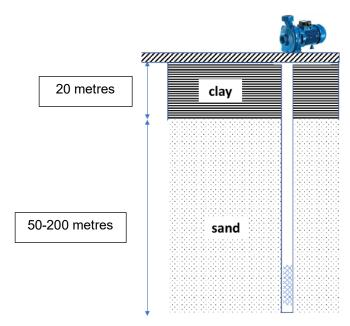


Figure 5: Soil profile in Sreemangal Upazila and location of tubewell screen.

<sup>&</sup>lt;sup>8</sup> Survey Report on 'Hydrogeological screening, slug test and geophysical logging on observation well units', conducted by the Department of Public Health Engineering (DPHE)







Figure 6: Containment technologies and their connections in Sreemangal Municipality (Source: Field Survey 2023/ O.CREEDS\_WaterAid Bangladesh).

<u>Emptying:</u> 77% households relying on septic tanks get service from private sweepers for emptying of the septic tank. It was observed from the survey that 23% septic tanks have been constructed in the last 5 years. According to the survey from 2023, the frequency of emptying of septic tanks or covered pits varies from 1 to 7 years depending upon the size, uses, etc.

However, about 70% of the septic tanks, connected to the soak pit are emptied within 6 years. About 71% of the septic tanks connected to open drains, open ground or water bodies are emptied within last 10 years. Almost 72% of single pit latrines emptied within 1-5 years. Besides the above information, it was also revealed during the discussion in FGDs and household visits that the demand for desludging septic tanks would increase shortly. Desludging of the septic tanks and pit is mostly (97%) done by private sweepers. In a few households, desludging is done by municipal sweepers and private agencies members. Around 39% of this withdrawal is done manually using a bucket and rope. 35% use electric pumps and some use (26%) manual pump— these reflect the use of the higher level of technologies by some of the workers. The municipality no Vacutug in operation<sup>9</sup>.

<u>Transportation</u>: The sludge withdrawn from the septic tanks and latrine pits by the cleaners is disposed of in various places. Based on the survey from 2023, it was observed that almost 17% of the respondents who use any kind of containment system informed that faecal sludge (sludge from the septic tank or covered pit latrines) is disposed of in open ground covered with soil away from the house. Besides, 83% of the faecal sludge is disposed of in the open environment like a drain, open ground, and water bodies.

*Treatment/Disposal:* Presently, there are no treatment facilities in the town.

#### 4.3 Open Defecation

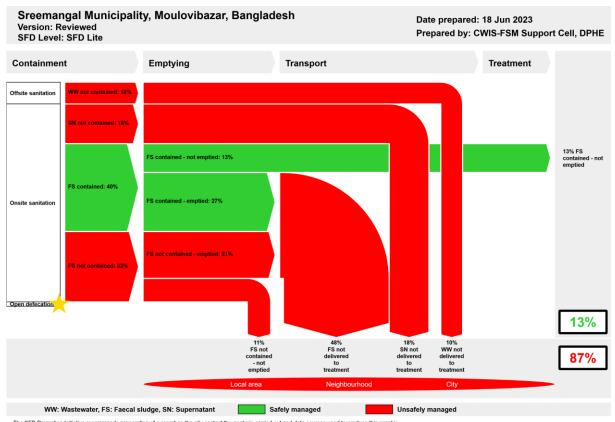
From HH surveys, KIIs and FGDs, it was found that 100% of citizens use some kind of toilet in the municipality. Thus, from the sanitation point of view, the town is considered an open defecation-free town.

<sup>&</sup>lt;sup>9</sup> KII at Municipality.



#### 4.4 SFD Graphic

The outcome of the SFD graphic shows that only thirteen percent (13%) of the excreta flow is classified as safely managed, and the remaining eighty seven percent (87%) is classified as unsafely managed (Figure 7).



The SFD Promotion Initiative recommends preparation of a report on the city context the analysis carried out and data sources used to produce this graphic. Full details on how to create an SFD Report are available at sfd.susana.org

Figure 7: SFD Graphic for Sreemangal Municipality.

The unsafely managed excreta originate from wastewater not delivered to treatment (10%), Faecal Sludge (FS) both contained and not contained - not delivered to treatment (48%), FS not contained - not emptied (11%) and 18% of supernatant not delivered to treatment.

The safely managed excreta originate from FS contained - not emptied (13%). However, the safely managed FS generated by this 13% of the population is temporary since FS from onsite sanitation systems will require emptying services in the short and medium term as they fill up.



## 5 Data and assumptions

The baseline survey conducted in May 2023 contains detailed data on different stages of the sanitation value chain. The SFD matrix is generated from these data, collected during sample household surveys, along with informal interviews, open-ended consultations, key informant interviews and focus group discussions with the municipality officials, educational institutions, health complex and general public. The SFD matrix was generated from these data. Finally, data from all these sources were triangulated to produce the SFD matrix, the SFD graphic and the SFD lite report.

The last census was carried out about 12 years ago. So, the actual population, household, and sanitation data are not updated yet. Most of the households with septic tanks do not know the actual type, size, and design desludging periods. Also, a large number of pit users are unaware of the emptying events and frequency of their pit emptying. Due to all these data gaps, some assumptions have been made to produce the SFD graphic. These assumptions were shared with key informants at the municipality and accepted by them.

Following assumptions were made for developing the SFD graphic for Sreemangal Municipality:

- ✓ The proportion of FS in septic tanks, fully lined tanks, and lined, open bottom tanks are considered 60%, 0%, and 100% respectively as per the guidance given in the Frequently Asked Questions (FAQs) in the Sustainable Sanitation Alliance (SuSanA) website.
- ✓ According to the population census in 2011 by the Bangladesh Bureau of Statistics (BBS), the population of Sreemangal Municipality was 23031. The urban population growth in Sreemangal is 1.88% per year. Considering 10% floating population, such as farmers and traders coming to the city every day, the present (2023) population is estimated to be around 31,679 (Table 1).
- ✓ There are around 0.2% of twin pit latrines in the containment system. So, it is assumed that all these twin pit containment technologies are defined as a lined tank with impermeable walls and open bottom (system T1A4C10, 0.2%). Based on the household survey, variable F3 for system T1A4C10 is set to 100%.
- ✓ There are around 33.2% of single pit latrines in the containment systems. So, it is assumed that all these single pit containment technologies are defined as lined pits with semi-permeable walls and open bottom, no outlet or overflow, where there is no 'significant risk' of groundwater pollution (system T1A5C10, 33.2%). Most of the single pit latrines are found to be emptied within 1-2 years. Based on the household survey, variable F3 for system T1A5C10 was set to 72%.
- √ 6.6% of septic tanks are connected to soak pits (system T1A2C5). They are well-constructed as per the field visit observation. The risk of groundwater contamination was deemed low, therefore that option was selected in the SFD Matrix.
- ✓ Around 70% of HHs using septic tank with a soak pit have a desludging frequency of 2-5 years. Based on the household survey, variable F3 for system T1A2C5 is set to 70%.
- ✓ There are 50.1% of septic tanks connected to the open drain, water bodies and open ground, 71% of which are emptied within 2-5 years. Based on the household survey, variable F3 for systems T1A2C6, T1A2C7 and T1A2C8 is set to 71%.
- ✓ Wastewater in T1A1C6 and supernatant in T1A2C6 are directly discharged into the river or the environment untreated. Therefore, variables W4c, W5c, S4e and S5e were set to 0%.
- ✓ Since there are no wastewater or faecal sludge treatment facilities in the town and all the collected FS is disposed untreated into the environment, variables F4 and F5 for all systems are considered to be 0%.



#### 6 References

#### Reports, literature and website

- Population and Housing Census, Bangladesh Bureau of Statistics (BBS), 2011.
- Bangladesh Meteorological Department, BMD (2003-2019)
- Survey Report on 'Hydrogeological screening, slug test and geophysical logging on observation well units', conducted by the Department of Public Health Engineering (DPHE)
- https://latitude.to/articles-by-country/bd/bangladesh/71974/sreemangal-upazila
- https://weatherspark.com/y/111978/Average-Weather-in-Maulavi-B%C4%81z%C4%81r-Bangladesh-Year-Round
- https://en.banglapedia.org/index.php/Sreemangal\_Upazila

#### **Key Informant Interviews (KIIs) (May 2023)**

- KII with Executive Engineer, Sreemangal Municipality.
- KII with DPHE Official, Sreemangal Municipality.
- KII with Office Assistant, Sreemangal Municipality

**Facilitators:** Md. Fazlul Haque (Project Manager), Md. Jawadul Kabir Showdha (Enumerator), O. CREEDS Ltd.







Figure 8: KIIs at Sreemangal Municipality. (Source: Field study 2023/O.CREEDS\_WaterAid Bangladesh).

#### Focus Group Discussions (FGDs) (May 2023)

- Municipality
- Public Place
- Educational Institution
- Health Complex











Figure 9: Focus Group Discussions at Sreemangal Municipality. (Source: Field survey 2023/O.CREEDS WaterAid Bangladesh).

#### Additional information

- To accelerate actions toward CWIS approach, WaterAid launched the project titled 'National and Bilateral WASH Advocacy (NaBWASHA)' funded by Bill and Melinda Gates Foundation (BMGF). WaterAid along with Municipal Association of Bangladesh (MAB) and Citywide Inclusive Sanitation-Faecal Sludge Management (CWIS-FSM) Support Cell of Department of Public Health Engineering (DPHE) commissioned the study 'Assess the flow of waste and develop Excreta Flow Diagram (SFD) and Waste Flow Diagram (WFD) for fifty municipalities of Bangladesh' to analyse the current state of faecal sludge management (FSM) and solid waste management (SWM) practices.
- In-depth information and data were collected for the towns which included project documents, master plans and baseline reports from the municipalities and national levels, statistical data like population and household income expenditure, GIS data and other geospatial data and satellite images, and open street maps (OSM). The Field Survey of the project was conducted from 27th May to 29th May 2023. The field survey includes household surveys, key informant interviews, focus group discussions. A KOBO server has been established to monitor FSM and SWM databases under the project. The results of the study are shared with the municipal authority and are considered as a basis for preparing investment projects by the government and development partners, and sustainable plans for operating and maintaining the systems by the municipal authorities.
- We would like to thank Md. Mohsin Miya, Mayor, Sreemangal Municipality; Md. Zaherul Islam, Executive Engineer; Ashim Roy, Office Assistant; Md. Saiful Islam, Sub-Assistant Engineer (DPHE), Sreemangal Municipality for providing all the reqssuired primary and secondary data and cooperating for Key Informant Interviews (KIIs) & Focused Group Discussions (FGDs). This report would not have been possible to produce without the constant support of Md. Mohsin Miya, Mayor, Sreemangal Municipality, who helped in conducting sample surveys and FGDs in the field.
- We also acknowledge the support of the Centre for Science and Environment, India for the promotion of SFD in Bangladesh.



Sreemangal Municipality, Bangladesh, 2025

#### Produced by:

Dr. Abdullah Al-Muyeed, Chief Operating Officer, CWIS-FSM Support Cell, Department of Public Health Engineering (DPHE), Bangladesh

Md. Shafiqul Hassan, Co-Chair, CWIS-FSM Support Cell, DPHE

Parimal Kumar Dev, CEO, Municipal Association of Bangladesh

Md. Tawhidur Rahaman, Technical Expert, CWIS-FSM Support Cell, Department of Public Health Engineering (DPHE), Bangladesh

Md. Tahmidul Islam, Technical Lead, WaterAid Bangladesh

Md Zarif Oeishik, Associate Officer- Technical, WaterAid Bangladesh

© Copyright

All SFD Promotion Initiative materials are freely available following the open-source concept for capacity development and non-profit use, so long as proper acknowledgement of the source is made when used. Users should always give credit in citations to the original author, source and copyright holder.

This SFD lite report is available from:

www.sfd.susana.org

#### SFD Promotion Initiative





















